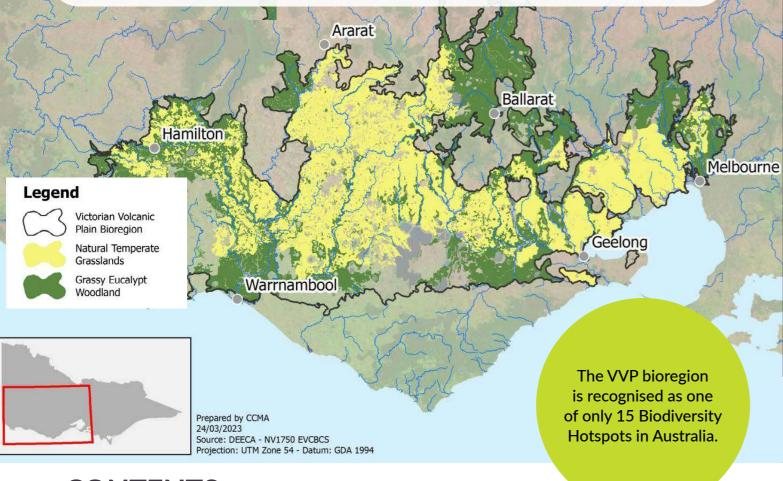
A GUIDEBOOK TO GRASSLANDS & GRASSY WOODLANDS OF THE VVP

ABOUT THIS GUIDE

This guide is designed to support land holders, managers and the wider community to maintain and improve the unique flora and fauna of our volcanic plains grasslands and grassy woodlands. Raising awareness and understanding of these unique ecosystems will help ensure that they are protected and restored for future generations.

Grasslands and Grassy Woodlands of the Victorian Volcanic Plain (VVP) are only found on the fertile basalt soils of south-western Victoria.



CONTENTS

•••••		
Why are Grasslands and Grassy Woodlands of the VVP so special?	3	Management Considerations
What can we do to help?	3	Weed Invasion of Grasslands and
What do these grassy communities look like?	4	Grassy Woodlands
Native Flora of the Grasslands & Grassy Woodlands of the VVP	6	Does your site support Grasslands or Grassy Woodlands?
Grasslands and Grassy Woodlands provide a		Stages to Recovery
diversity of habitats	8	Case Study 1: Steve Donaldson,
Native Fauna of the Grasslands		Property Owner and Manager
& Grassy Woodlands of the VVP	10	Case Study 2: Peter Brew and Simone Koch,
Aboriginal Cultural Heritage	12	Hobby Farmers
How can we Protect and Restore Flora and Fauna Habitat in Grasslands and Grassy Woodlands?	14	Case Study 3: The Austin Family, Owner operators of Austin Wines

WHY ARE GRASSLANDS AND GRASSY WOODLANDS OF THE VVP **SO SPECIAL?**

In spring and summer, they delight us with spectacular displays of wildflowers and grasses.

Grassy ecosystems exist as small, isolated patches in a landscape largely cleared for agriculture and urban development. These precious remnants are mostly on private land with small areas on public sites such as roadsides, rail reserves and cemeteries.

They provide vital habitat for a diverse range of plants and animals, including numerous threatened species.

Indigenous cultural practices reflect the deep connection that Traditional Owners have to this landscape.

Reducing pressures from weeds, feral animals, livestock, land clearance, and other human activities helps protect native biodiversity and maintain ecosystem function.

WHAT CAN WE DO To help?

Appropriate land management practices can help maintain and improve the condition of these grassy communities.

Getting to know plants and animals that live in these communities can increase our understanding of ecosystem health and help guide land management decisions.

16

20

21 22

26

28

30

These unique communities are among Australia's most threatened ecosystems, OCCUPYING 1% LESS THAN 0F THEIR FORMER EXTENT.

n

WHAT DO THESE GRASSY COMMUNITIES LOOK LIKE?

Natural grasslands and grassy woodlands are types of native vegetation where native grasses are the dominant feature on the ground. The grassy communities that occur on the Victorian Volcanic Plain are officially classified as Natural Temperate Grassland and Grassy Eucalypt Woodland. Both grasslands and grassy woodlands grow on flat to undulating plains with occasional stony rises, on cracking clay soils derived from volcanic basalt. These soils tend to be fertile but poorly draining.

The dominant grasses, herbs, shrubs or trees can vary between different grassland or woodland communities and are influenced by site conditions such as soil type, rainfall, grazing, nutrients and weed cover.

Natural Temperate Grasslands of the Victorian Volcanic Plain

The ground layer is dominated by native tussock-forming grasses. The main grasses are perennial meaning they live throughout the year - and include Kangaroo-grass, Wallaby-grasses, Spear-grasses and Tussock-grasses. The spaces between tussocks can contain a variety of colourful wildflowers such as lilies, daisies, sundews and orchids. Many of these only emerge during spring to early summer, particularly in years with good rainfall. The nationally Endangered Golden Moth Orchid is only found in the grassy communities of the VVP.

Trees are usually absent or very sparse in the grasslands.

Below: Grassland dominated by Spear-grasses and Wallaby-grasses.



Grassy Eucalypt Woodlands of the Victorian Volcanic Plain

The main difference between the grassland and grassy woodland is a greater presence of trees. Historically, the two communities intergraded, forming a mosaic of grassy vegetation with variable tree cover.

The grassy woodland is an open woodland typically dominated by River Red Gums up to 15 m tall. In higher rainfall areas, Swamp Gum or Manna Gum may be prominent, while in areas of lower rainfall Grey Box or Yellow Box tend to take the place of River Red Gums. A few other trees and shrubs may be present such as Lightwood, Black Wattle, Blackwood, Drooping Sheoak, Silver Banksia, Prickly Tea Tree or Sweet Bursaria. The ground layer has similar grass and herb species as the natural grassland.

Conservation Rating

The Natural Temperate Grassland of the Victorian Volcanic Plain and the Grassy Eucalypt Woodland of the Victorian Volcanic Plain are both critically endangered under the Commonwealth Environment Protection and Biodiversity Conservation Act (1999).

Key Threats to Grassy Communities

 Vegetation loss through clearing, overgrazing or land use change
 Unsuitable burning or

slashing regimes
Inappropriate application of herbicides or fertilisers

Weed invasion

Woodland sites where trees have been removed can sometimes look a bit like a natural grassland. These communities are known as 'derived' grasslands.

Above: River Red Gum woodland

NATIVE FLORA OF THE **GRASSLANDS** & **GRASSY** WOODLANDS OF THE VVP

Grasses







Spear Grass Austrostipa spp.



Wallaby Grass Rytidosperma spp.



Weeping Grass Microlaena stipoides

Pink Bindweed Convolvulus erubescens



Featherheads Ptilotus macrocephalus



Showy Podolepis Podolepis jaceoides



Button Wrinklewort

Wildflowers



Blue Pincushion Brunonia australis



Hoary Sunray Leucochrysum albicans subsp. tricolor



Murnong/ Yam Daisy Microseris walteri



Spiny Rice-flower Rutidosis leptorhynchoides Pimelea spinescens subsp. spinescens



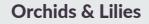
Blue Devil Eryngium ovinum



Clover Glycine Glycine latrobeana



Grassland Sundew Drosera hookeri







Golden Moth Orchid Diuris basaltica

Golden Cowslip Orchid Diuris behrii





Milkmaids Burchardia umbellata

Fungi & Lichen



Yellow Navel

Lichenomphalia chromacea



Vermilion Grisette Amanita xanthocephala





6 | 7

Trees & Shrubs



River Red Gum Eucalyptus camaldulensis



Black Wattle Acacia mearnsii



Sweet Bursaria Bursaria spinosa



Drooping Sheoak Allocasuarina verticillata



Silver Banksia Banksia marginata



Tree Violet Melicytus dentatus





Woodland trees and shrubs provide food as well as nesting sites and hollows for birds, bats and possums. Birds of prey use them as perches while hunting over the grasslands.

Wetlands and flooded grasslands with reeds, sedges and rushes are used for waterbirds, frogs and macroinvertebrates. Critically endangered 'Seasonally Herbaceous Wetlands (Freshwater) of the Temperate Lowland Plains' ecological community can be interspersed between grasslands and grassy woodlands.

GRASSLANDS AND GRASSY WOODLANDS PROVIDE A DIVERSITY **OF HABITATS**



Mosses, lichens, liverworts, algae and fungi form a protective soil crust, helping to hold moisture and reduce weed invasion.

Fallen logs, tree stumps and leaf litter create habitat for small mammals, echidnas, reptiles and invertebrates.

Fungi, bacteria and invertebrates live and work within fallen timber and the organic ground layer, returning nutrients to the soil.

Tussock grasses with wildflowers, small shrubs, open spaces and ground features like soil cracks and rocks, all provide food and shelter for invertebrates, birds, small mammals, frogs and reptiles. These soil cracks are very important refuges during fire.

Both living and dead paddock trees provide foraging and nesting sites, and refuges in hollows or under bark. They connect habitats, helping animals move across the landscape.

The shade and leaf litter under trees help seedlings to establish.

NATIVE FAUNA OF THE GRASSLANDS & GRASSY WOODLANDS OF THE VVP



Wedge-tailed Eagle Aquila audax



Black-shouldered Kite Flanus axillaris



Southern Boobook Ninox novaeseelandiae



Tawny Frogmouth Podargus strigoides



Sugar Glider Petaurus breviceps



Blue Tongue Lizard Tiliqua scincoides





Synemon plana

VULNERABLE

Grassland Specialist.

This bright day-flying moth

prefers grasslands with lots

of wallaby and spear-grasses

- its larval food plants. Grass

tussocks provide shelter

and egg-laying sites, but

the moths also need open

spaces for basking and

attracting mates.

Plains Wanderer



Grassland Specialist. This shy, quail-like bird prefers sparse native grasslands, feeding on seeds, leaves and invertebrates. It builds a grass-lined nest in a hollow scratched into the ground between tussocks.



VULNERABLE

Grassland Specialist.

This legless lizard grows up

to 30cm long. Found only in

grassland and nearby grassy

woodland, it hunts spiders

and insects. It shelters at the

base of grass tussocks, in

soil cracks or beneath logs

and rocks.



Corangamite Water Skink Eulamprus tympanum



Found nowhere else, this elusive skink lives on stony rises near wetlands on the VVP, feeding on terrestrial and aquatic invertebrates. Rock piles are a critical

component of their habitat, providing cool and humid refuges over summer.



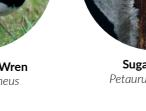




Eastern Yellow Robin Eopsaltria australis




Superb Fairy Wren Malurus cyaneus







Native Bees Lassioglossum lanarium





Little Whip Snake Suta flagellum



Little Forest Bat Vespadelus vulturnus

Common Froglet

Crinia signifera



Echidna Tachyglossus aculeatus



Spotted Marsh Frog Limnodynastes tasmaniensis







Grassland Earless Dragon Tympanocryptis pinguicolla



Grassland Specialist. Growing to only 15cm long, this cute little dragon shelters amongst grass tussocks, in spider burrows, and beneath rocks. Not seen on the basalt plains in recent decades, there are hopes it is hanging on in the eastern areas of the VVP.



Swift Parrot Lathamus discolor



This colourful parrot breeds only in Tasmania and migrates to the mainland each autumn-winter -the longest migration of any parrot in the world! Victoria's grassy woodlands are an important foraging habitat.



Grey-headed flying-fox Pteropus poliocephalus



One of the world's largest flying foxes, it forages in woodland trees, helping to disperse pollen and seeds.





Also known as the Growling Grass Frog, this large green and gold frog lives in grasslands near permanent or seasonally flooded water bodies. Over winter it hibernates beneath logs, rocks, grass clumps and in deep soil cracks.

ABORIGINAL CULTURAL HERITAGE

Traditional Owners hold a rich cultural knowledge and strong spiritual connection to Country, and have managed the land in a culturally sensitive and environmentally sustainable way for millennia. Many different kinds of cultural heritage values are associated with the grasslands and grassy woodlands of the VVP. Burial sites, artefact scatters, shell middens, stone structures and scar trees are physical reminders of the connection that Aboriginal people have with this landscape. There are also numerous intangible attributes that are passed across generations, such as **songlines**, **stories** and other cultural practices and **knowledge systems**. Particular places and plant or animal species all hold important cultural and ecological significance.



Grasslands as a rich resource

The diversity of plants and animals living in grassy communities are a rich resource, providing food, medicines and materials.

Roots and tubers of flowers and other herbs provide an important source of carbohydrate; wattle and grass seeds can be ground up for making breads, and nectar-rich flowers like those of Silver Banksia make a delicious, sweet drink when soaked in water. Plants are also a valuable source of medicines.

The fibrous stems and leaves from riceflowers, flax-lilies and grasses are used to make rope, nets and baskets. Implements and tools can be carved out of wood from wattles, eucalypts and she-oaks. Bark removed from large trees can be used to make canoes, shields and shelters.



Grasses are an important food resource for their nutritional values and for traditional weaving practice

Protecting cultural heritage

Many cultural assets have survived decades of agriculture and other land uses and need on-going protection. Both physical and intangible values are a precious part of the heritage of the whole community. They provide Traditional Owners with insightful links to their culture and their past. In Victoria, Aboriginal artefacts and cultural places are protected by law, under the *Aboriginal Heritage Act* (*Vic*) 2006.

Private landholders play an important role in protecting and preserving cultural heritage. You can find out about Traditional Owners' ongoing connection to Country by engaging with the relevant Registered Aboriginal Party (RAP) Groups. Inviting Traditional Owners to access Country with you offers invaluable opportunities to learn together in caring for and managing native grasslands and grassy woodlands. Land management that maintains and protects ecosystems and species will also help to preserve cultural heritage values.



Cultural burning

Aboriginal people have used fire for thousands of years to manage grasslands and grassy woodlands. These burns are typically patchy, low intensity fires that trickle through the landscape. Removing thatch to maintain the open grassland structure allows important food and medicine plants to thrive, and the fresh grass growth after the fire attracts herbivores like kangaroos, for hunting.

12 | 13

If you discover cultural heritage values, you need to report it to Aboriginal Victoria or the relevant RAP. You can also enter into a voluntary Cultural Heritage Agreement with a relevant RAP to work together to manage and protect Aboriginal cultural heritage places and/or objects.

HOW CAN WF **PROTECT** AND **RESTORE FLORA** AND FAUNA HABITAT IN GRASSLANDS AND GRASSY WOODLANDS?

GIVE NATIVE SEEDLINGS THE BEST CHANCE OF SURVIVAL

by controlling pest animals, such as rabbits and hares.

Help small mammals, birds and reptiles survive by reducing numbers of foxes and cats.

AVOID FERTILISERS

near native grasslands, woodlands and paddock trees. They can kill native plants and favour weed species.

AVOID CULTIVATION. **HEAVY VEHICLES AND OTHER FORMS OF SOIL** DISTURBANCE

which destroy soil cracks, spider burrows, fungal networks and lichen crusts. Disturbed soil encourages weed invasion.

CONTROL THE SPREAD OF WEEDS.

taking care that herbicides don't adversely affect native plants. Ensure weed seeds are not inadvertently brought into grasslands on machinery and vehicles.

LIMIT PESTICIDE USE

to leave more insects for birds and other fauna, and encourage beneficial invertebrates.

AVOID RODENTICIDES

which can have unintended lethal consequences for owls, frogmouths and other birds of prey.

MAINTAIN **NATURAL WETLAND** SYSTEMS.

and exclude stock in times of heavy rain.

USE CAREFUL GRAZING REGIMES CONTROLLED BURNING OR SLASHING

to maintain an open native tussock grassland with spaces for native herbs, wildflowers and bare ground.

Revegetation can be used to increase diversity and structure or to extend and buffer an ecological community. It is important to use local species appropriate to the vegetation community at the site.

LEAVE TREE STUMPS. LOGS. **DEBRIS AND ROCKS**

as fauna habitat and nutrients that will eventually be returned back into the soil.

How can these actions also benefit farms?

- Native grasslands and grassy woodlands thrive in low nutrient soils, without the need for fertilising.
- Grassy communities are more drought resistant, and help prevent loss of topsoil.
- Limiting pesticide use increases the abundance and diversity of insect pollinators, beneficial soil invertebrates and natural pest control agents.
- Improving habitat for insectivores like birds, microbats and lizards can help control populations of pest insects.

- Rotational grazing can reduce invasive weeds and encourage protein-rich native grasses, increasing the availability of green pick when improved pastures are drv.
- Summer-growing native grasses pose less of a fire risk, and provide feed for livestock when other pastures are sparse.

RETAIN BOTH LIVING AND DEAD PADDOCK TREES -

it can take a **CENTURY** for hollows to develop!

Protect paddock trees with fencing wider than their canopy to help seedlings regenerate.

> Allow fallen logs and debris to accumulate beneath them.

PROVIDE MORE HABITAT.

Encourage natural recruitment by limiting grazing pressure and weed invasion.

- Retaining debris, protecting soil crusts and encouraging digging fauna like echidnas, all help to recycle nutrients, improve soil structure and maintain healthy, fertile soils.
- Paddock trees provide shelter and shade for livestock.

MANAGEMENT CONSIDERATIONS

Management techniques for grasslands and grassy

any points of significance. The information gathered

Biomass Management



Burning

Fire is a very effective tool for reducing grassland biomass, controlling weeds and stimulating the germination and growth of many native grassland species.

Season and frequency of burning are important. Timing will depend on the type of plant community present, the desired outcome and the prevailing conditions. A late summer to early autumn burn is generally considered best for avoiding the reproductive cycle of most plants and animals. In weedier sites, an early spring burn can help reduce cover of cool-season annual weeds prior to setting seed. Fire frequency depends on how much growth has accumulated and the type of grassland being managed. Grasslands dominated by Kangaroo Grass respond well to a fire interval of 2-5 years. Grassy woodlands require longer fire intervals (at least 6-7 years) to allow shrubs and trees to regenerate. For larger remnants, mosaic or patch burning helps to retain some refuges for animals.

It is important to consult with your local Catchment Management Authority or Council before planning controlled burns.

Below: A low intensity burn



Grazing

Carefully planned livestock grazing can be used to reduce plant biomass in previously grazed grasslands. Careful timing, frequency and intensity of grazing are critical for ensuring that the grasslands are not negatively impacted. Continual or set stocking can compact soil, destroy soil crusts and fungi, lead to weed invasion and prevent native plant recruitment. Kangaroo Grass tends to be replaced by more grazing tolerant exotic or native grasses when stock disturbance is high. Grazing in woodlands can prevent the recruitment of new eucalypts which are needed to replace old canopy trees.

Removing stock when most native plants are growing, flowering or setting seed (usually mid spring to early summer) leads to the best outcomes. Livestock should Fencing allows for better management of grazing and canopy tree recruitment.

be avoided in sites that have not been grazed in the past, as many native plants, like lilies, orchids and daisies, disappear even under light grazing pressure.

Slashing

Where grazing or burning is not possible, slashing to a height of at least 100 mm can be used to reduce biomass while allowing native grasses to re-grow from above the ground. Slashing should be avoided between early spring and mid to late summer when most native plants are flowering or setting seed. Cutting and baling to remove slashed material, prevents the smothering of native plants and can help control introduced grasses by removing weed seed and nutrient.

WEED INVASION OF GRASSLANDS AND GRASSY WOODLANDS

Introduced plants compete with native plants for space, water and nutrients and degrade grassy ecosystems. Soil disturbance is the major factor that encourages weeds to grow. Careful management can reduce or prevent weed establishment and spread.

Weed seeds can be introduced in many ways including transportation on machinery, in contaminated fodder, carried on the coats of animals, in clothing and in the movement of water, soil, gravel that can be washed or blown in.

Weeds can be controlled using a combination of physical removal and chemical or biological control, as well as careful land management practices (e.g. fire, grazing). Herbicides can be an effective method to control weeds, but without careful planning can kill native grassland plants, and lichen and moss that protect the soil. It is important to use the right herbicide in the right way.



African Boxthorn

Lycium ferocissimum



Galenia, Carpet Weed Aizoon pubescens



Gorse Ulex europaeus



Sweet Briar Rose Rosa rubiginosa

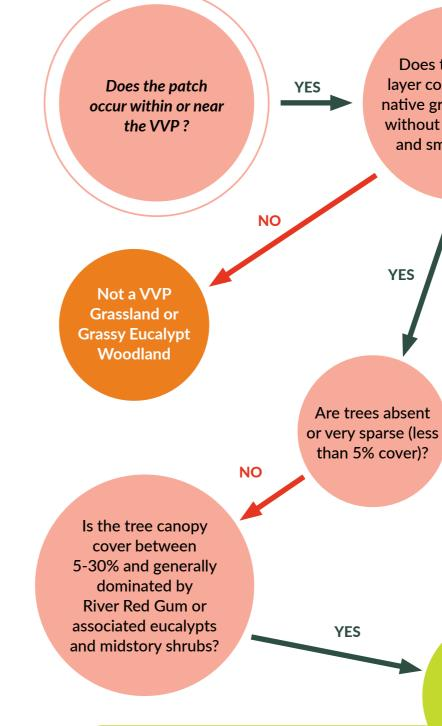


South African Weed Orchid Disa bracteata



Chilean Needle Grass Nassella neesiana

DOES YOUR SITE SUPPORT **GRASSLANDS** OR **GRASSY** WOODLANDS?



GRASSY EUCALYPT WOODLAND

Trees and shrubs of various ages, with hollows and fallen logs. Diverse ground layer with inter-tussock spaces containing native herbs and shrubs, soil crusts, cracks and rocks.



Artichoke Thistle Cvnara cardunculus



Sweet Vernal Grass Anthoxanthum odoratum



Serrated Tussock Nassella trichotoma

Spear Thistle

Cirsium vulgare



Fog Grass Holcus lanatus



Phalaris Phalaris aquatica

Does the ground layer contain mostly native grasses with or without native herbs and small shrubs?

YES

NATIVE GRASSLAND

Diverse ground layer with inter-tussock spaces containing native herbs, soil crusts, cracks and rocks.

YES

NATIVE GRASSLAND



STAGES TO RECOVERY

Condition States of Natural Temperate Grasslands

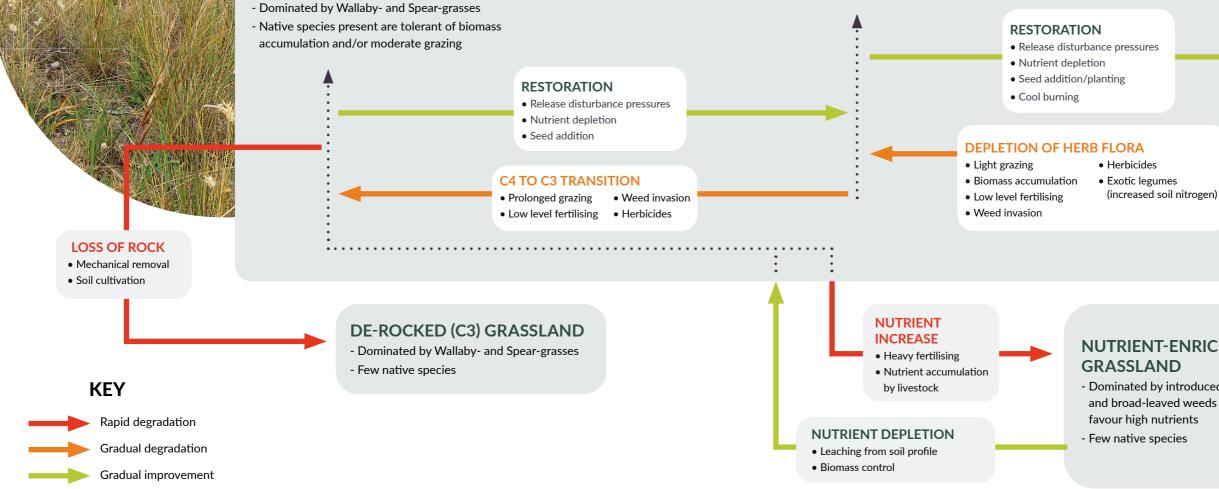
The condition or state of natural grasslands reflects their history and management.

Management practices that reduce biomass accumulation (including strategic grazing and burning), targeted weed control and revegetation can all help to improve grassland condition and encourage the growth of native herbs and wildflowers.

Grasses photosynthesise through two different pathways, C3 and C4. C3 grasses are winter-active and C4 grasses are summer-active.

THEMEDA (C4) GRASSLAND

- Dominated by Kangaroo Grass - Native species are less tolerant of biomass accumulation and/or moderate grazing



COOL-SEASON (C3) GRASSLAND

HERB-RICH GRASSLAND

- Usually dominated by Kangaroo Grass
- A diversity of native herbs, wildflowers, small shrubs and other native grasses, including grazing-sensitive species

sures		
A		
cides		
c legumes	5	

NUTRIENT-ENRICHED

- Dominated by introduced grasses and broad-leaved weeds that favour high nutrients

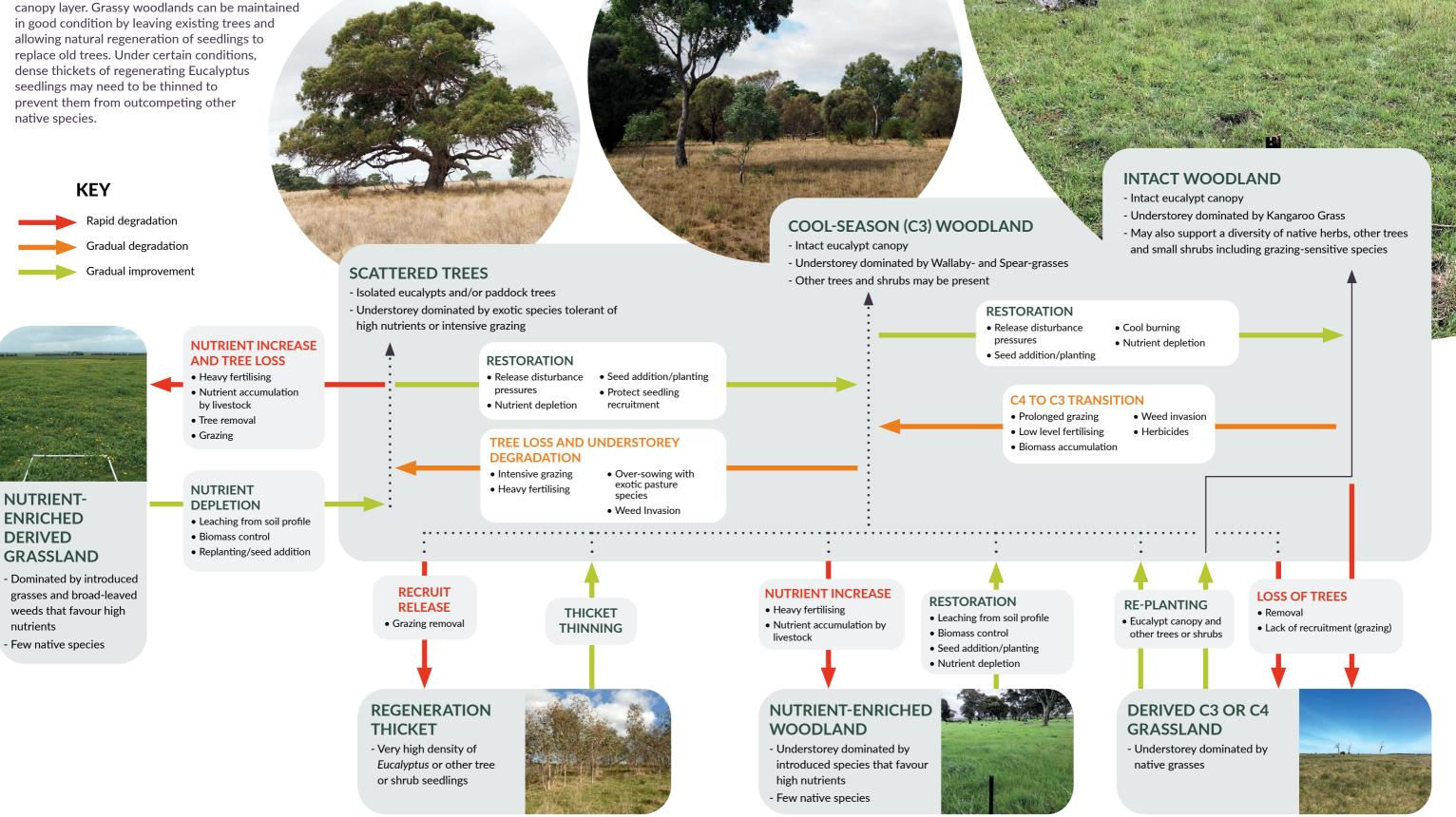


STAGES TO RECOVERY

Condition States of Grassy Eucalypt Woodlands

The understorey condition states of grassy woodlands are very similar to those of natural grasslands, and will therefore respond in much the same way to the management practices described for grasslands.

Additional management considerations relate to the



CASE STUDY 1

Steve Donaldson Property Owner and Manager

Since integrating natural grasslands into his whole farm management, Steve Donaldson has come to appreciate the many benefits that this approach can bring, both at a business and personal level.

Steve Donaldson has been managing the family's merino sheep farm near Inverleigh for the last 25 years. Back in the wet summer of 2010-11, when parts of the farm were not needed for grazing, Steve noticed a flush of new tree seedlings in a large area of the property. Thinking that this might be the start of something special he sought advice from his local CMA. He soon learnt that this was indeed a rare patch of natural grasslands and grassy red gum woodlands, connecting the adjacent Inverleigh Flora Reserve along 12 km of creek lines to the Bannockburn Reserve in the east. Funding opportunities through the CMA supported Steve to fence off 52 ha of grassy woodland, allowing him to avoid grazing the area between early spring to mid-summer, when native grasses are flowering. Steve finds that this grazing regime fits in well with his farming practices, as at this time of the year, there is usually plenty of improved pasture available elsewhere. It also has the benefit of offering a source of extra feed in drier years when improved pastures need to be rested. Steve notes that native grasses stay green for longer and the extra 2-3 weeks of green pick at the end of summer puts more weight on his sheep at a time when improved pastures have dried off. As a bonus, the large paddock trees provide valuable shelter for the sheep over those hot summer months. The sheep are usually left on the native pastures until the autumn rains break. In particularly wet years, the native grasslands are not needed for grazing, and are rested to allow native seedlings to establish. Fallen logs are no longer seen as a source of firewood, instead being left to lie as fauna habitat.

> Habitat trees fallen logs left lying beneath large paddock trees that are full of hollows. Careful grazing management has allowed for natural recruitment of new trees.

Seasonal grazing promotes the growth of native grasses, which provide green pick towards the end of summer, when improved pastures have dried up.

Stock have been excluded from a further 8 ha of Steve's grassy woodland which is now dedicated to conservation. Steve has been rewarded with a noticeable increase in the amount of native grasses and wildflowers, including orchids, in this area. In addition to adopting a grazing regime that supports native grasses, Steve has secured extra CMA funding to help treat box thorn and the highly invasive tussock and needle grasses, as well as control rabbits. While this does impose an extra workload to running the farm, the techniques learnt are now being applied across the whole property. Steve is also very vigilant at minimising the re-introduction of Chilean needle grass –ensuring that vehicles and machinery are free of grass seeds before entering the property.

Steve is keen to adopt more sustainable regenerative agricultural techniques, and has been attending workshops and courses to learn more about soil health and integrated pest management. He hopes that avoiding the use of fertilizers and insecticides in the native grasslands will promote healthier soils and beneficial organisms that can control pests like red-legged earth mites. Aside from the obvious benefits to native ecosystems, such practices could offer significant cost savings associated with purchasing chemicals.

Steve has gained a much greater appreciation for, and understanding of, native ecosystems and cultural heritage. He is proud to be part of a project that goes far beyond the boundaries of his farm, connecting parcels of bushland across the landscape and providing benefits to the greater community.

Steve Donaldson (centre) with Corangamite CMA staff Madeleine Slingo (left) and Jess Lill (right)



CASE STUDY 2

Peter Brew and Simone Koch Landholders

Initially attracted by the farm's investment potential, Peter and Simone quickly fell in love with its rare grassy communities and are now hooked!

Melbourne architects and lecturers, Peter Brew and Simone Koch, bought their 100 ha property adjoining the Bannockburn Reserve, six years ago. They soon met up with the Friends of Bannockburn Bush who introduced the enthusiastic couple to the native flora and fauna of the woodlands, and provided a wealth of advice around weed control. Soon Peter and Simone decided to design and build an eco-home on the property so that they could dedicate their spare time to caring for and nurturing their grasslands. It has become an obsession and true labour of love.

Thanks to the vision of previous owners, parts of the property have been set aside for conservation since the 1980s, and progressively expanded to encompass the entire 50 ha of grasslands and grassy woodlands. Support through environmental offset programs and partnerships with the CCMA and locals Friends Group, has boosted their capacity to treat woody weeds like box thorn and gorse, control pest animals, and also provided invaluable guidance and advice on managing these special ecosystems.

With the removal of sheep seven years ago, and ongoing dedicated weed control, there have been noticeable differences in the quality and extent of the Simone Koch and Peter Brew have embraced learning about the grasslands and grassy Manna Gum woodlands on their property, and are dedicating their spare time to caring for and improving these unique ecosystems.

grasslands. In spring they come alive with colourful wildflowers - chocolate lilies, Austral stork's-bills, common everlastings, blue pincushions, featherheads just to name a few. Thirteen species of orchids have been recorded so far, progressively flowering from autumn to spring. Perhaps one of the most special finds are several large patches of the nationally threatened clover glycine. They share their property with a diversity of fauna species - from echidnas and wallabies, to wedgetail eagles, owls, tawny frogmouths and large flocks of white-winged choughs (Peter's favourites). Simone has observed pardalotes and white-faced herons nesting in the woodland trees and pobblebonk frogs are sometimes heard in the grasslands when weeding.

Peter and Simone avoid the use of chemical herbicides and painstakingly dig or grub out weeds like South African weed orchid, flatweed, slender thistle, phalaris and serrated tussock grass (apparently the taproots of flatweed make a very nice tea and can also be pickled!). For widespread grass infestations it's been a matter of trial and error to see what works best. For example, slashing before seed set has worked well for new infestations of the perennial brown top bent grass.

Along the fringes of the woodland, new eucalypt seedlings sometimes need to be kept in check to ensure they don't encroach too much into the grasslands, but Peter and Simone are careful to leave some young trees to replace the big old paddock trees when they eventually die. They have noticed that the conditions beneath these trees favour the growth of native plants over the exotic pasture grasses. Clover glycine, for example, is often found growing close to manna gums. Thinning out dense stands of river red gum seedlings has encouraged more native rice grass and speargrasses in the ground layer. Another facet of their grassy woodland management has included propagating and reintroducing a more diverse midstory, with shrubs like tree violet, snowy mint-bush and sweet bursaria to provide an extra structural layer.

Keeping a watchful eye, Peter and Simone spend approximately 20 hours a week each, walking through targeted conservation areas of their property with hand tools and buckets, as well as assessment without tools once a month which takes a whole day. Their main approach is to observe the country, work with the weather and climatic conditions, and gently steer the vegetation community in the right direction by allowing the native plants to flourish while holding back the undesirable ones.

Simone's and Peter's advice to other landholders thinking about caring for some grassy woodlands is "Just do it! Find some good field guides to familiarise yourself with the local flora, start weeding the best quality parts of native vegetation and expand from there, and walk the site weekly". Their long-term vision is for their grassland and grassy woodland to become part of the Bannockburn Reserve - a lasting legacy for the entire community.



Common Eutaxia

Rabbit-eared Sun Orchid

Peter's experience as a CFA volunteer has given him the confidence to trial autumn burning as a way of controlling perennial grasses like Yorkshire fog and quaking grass, across parts of the grasslands. This has proven to be highly successful for reducing biomass, tipping the balance from exotic to native grasses and creating space for wildflowers.



Austral Stork's-bill



Nodding Greenhood

A rare patch of Yellow Box grassy woodland being cared for on the Austin family's vineyard property.



The family business is now run by their son Scott and his wife Belinda, who are eager to learn more about the woodlands and how they might fit into their business operations. They are keen to explore the marketing potential of their grassy woodlands, as a way of bringing these unique ecosystems to the attention of the wider community.

Together with operations manager, Tim James, the family are steering their vineyard management towards more sustainable practices. They hope to harness the benefits offered by the woodland's biodiversity, such as native pollinators and beneficial birds, microbats and insects to help reduce the need for pesticides in the nearby vineyards. They have already expanded the areas of native vegetation, engaging local school groups in revegetation projects to create natural corridors between the woodland and nearby creek lines. Future revegetation plans include a "planting for pollinators" focus.

CASE STUDY 3

The Austin Family Owner operators of Austin Wines

When Richard and Pamela Austin purchased their property in the Moorabool Valley, they didn't realise that it contained a rare patch of threatened grassy woodland. Now, the Austin family is keen to learn more about this special plant community and want to share it with the public.

Richard and Pamela had a desire to grow grapes and make wine, and purchased their beautiful acreage in Sutherlands Creek in 1990. The 30 ha woodland has not been grazed since horses were removed in 2014, but the significance of the grassy Yellow Gum Woodland was not fully appreciated until they were approached by CCMA staff in 2020.

Since then, Richard has worked with the CCMA to treat weeds like box thorn, serrated tussock grass, horehound and carpet weed. Understanding the value in protecting the woodland's habitat, fallen logs are now left to lie. Regular monitoring by researchers from the Arthur Rylah Institute has helped guide management decisions for caring for the vegetation community at the site.

Richard would like to encourage local naturalists to record the flora and fauna that live in the woodland. He has a vision of providing a parking area with interpretive signs, encouraging cellar door visitors to pause, appreciate and learn more about these grassy communities. Ensuring that the grassy woodlands are protected for future generations to enjoy is important to the Austin family. They would like to see them become a community-focussed place, a place of learning and nature appreciation. Left to right: Tim James with Richard, Belinda and Scott Austin

Dead trees provide perches and hollows for wildlife



A GUIDEBOOK TO GRASSLANDS & GRASSY WOODLANDS OF THE VVP

This guide was developed on the lands, waters and seas of the Wadawurrung People of the Kulin Nation and the Kirrae Whurrong, Djagurd Woorroong, Gulidjan and Gadubanud People of the Maar Nation and the CCMA acknowledges them as the Traditional Owners.

This guide was developed by Ecological Associates, in partnership with the Protecting the Victorian Volcanic Plains Project Team. This project utilises a partnership approach. It is an initiative of the Wadawurrung Traditional Owners Aboriginal Corporation, the Department of Energy, Environment and Climate Action, the Geelong Field Naturalists Club, Greening Australia, the Golden Plains Shire Council, Geelong Landcare Network, Trust For Nature, Arthur Rylah Institute for Environmental Research and Sustainable Biorich Landscapes.

This program is supported by the Corangamite CMA, through funding from the Australian Government National Landcare Program.

PHOTOGRAPHS KINDLY PROVIDED BY:

- Rob Addinsall Clare Aitken Nevil Amos Mark Antos Julia Black Peter Brew
- Angus Donaldson Renate Faast Brad Farmilo Geoff Heard Ian McNiven Simone Koch
- Frank Lane Media Jess Lill Peter Menkhorst David Pearce Trevor Pescott Debbie Reynolds
- Dean Robertson Peter Robertson Mick Roderick courtesy of Mindaribba LALC Emily Scicluna
- Madeleine Slingo Donna Smithyman Elspeth Swan The Woodlands and Wetlands Trust Corangamite CMA

FURTHER INFORMATION ABOUT VVP GRASSLANDS AND GRASSY WOODLANDS CAN BE FOUND AT:

www.ccma.vic.gov.au/projects/victorian-volcanic-plains www.wadawurrung.org.au www.easternmaar.com.au



Australian Government













Geelong Landcare Network



Energy,

nment

and Climate Action

ORIA





FL_14532